

#### QUICK APPRAISAL - Public Use

Government of Western Australia Department of Mines, Industry Regulation and Safety

Page 1 of 7

QUICK APPRAISAL DISCLAIMER: This report has been compiled from various data sources received from a number of agencies and with information supplied by applicants for mining tenements. No responsibility is accepted for any error or omission. The Commonwealth of Australia (c) 2002, through Geoscience Australia and Department of Defence maintains copyright over those parts of the topographic data it has provided for display in TENGRAPH. Users wishing to use the data in its unaltered form should contact Geoscience Australia at ... Confirmation of the extent and composition of any Native Title Claims should be sought from the Native Title Spatial Services Landgate. Tengraph does not identify any land that has been alienated from the Crown before 1 January 1899 and a search of title records should be carried out through Landgate to identify this category of land. Land alienated from the Crown prior to 1 January 1899 may be open for mining only in respect to gold, silver and precious metals.

### APPRAISAL ID: M 30/256

Tenement Status:	Live Boundary Type: Granted Live		
Holder/Applicant:	CARNEGIE GOLD PTY LT	ſD	
Markout Date:	03/05/2016 16:46:00		
Lodgement Date:	11/05/2016 16:05:00		
Object Area:	7492.57 Ha.	Centroid:	(29° 49' 4" S, 120° 32' 4" E )
Appraisal Options	: Admin Boundaries Affected	d, Tenements Affeo	cted, Land Affected, Native Title
	Details, Petroleum, Service	es/Infrastructure Af	fected, Map Sheet Details
Datum:	GDA94		

### ADMINISTRATION BOUNDARIES AFFECTED

Name	Туре	Encroached Area	Encroached Percentage
ULARRING	Land District	7492. 5698HA	100%
EASTERN LAND DIVISION	Land Division	7492. 5698HA	100%
MENZIES SHIRE	LGA (Shire) Boundaries	7492. 5698HA	100%
MULLINE	Townsite Boundary	46. 0079HA	0.61%
N COOLGARDIE M F ULARRING DIST 30	Mineral Field Boundaries	7492. 5698HA	100%

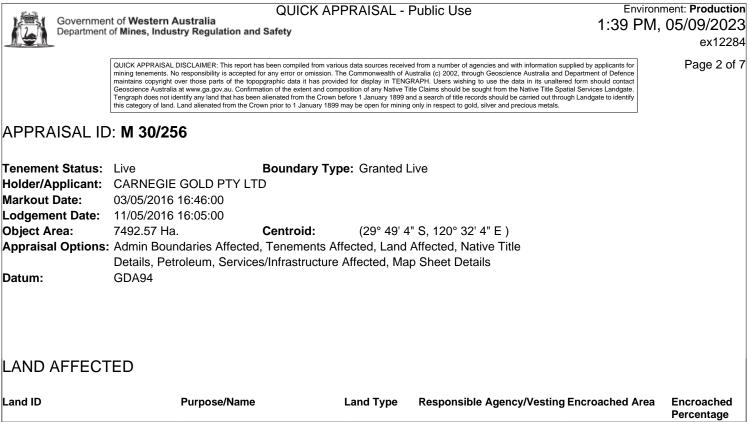
### TENEMENTS AFFECTED

Tenement ID	Marking out/Lodgement	Holder/Applicant(s)	Status	Encroached Area	Encroached Percentage
E 30/491 Deal ld: RN23/152	N/A		Registered	441.68HA	5.89%
E 30/561	17/03/2023 08:30:00	HAMELIN TANAMI PTY LTD	Pending	413.3406HA	5.52%
E 30/564	17/03/2023 08:30:00	AMERY HOLDINGS PTY LTD	Pending	96.2116HA	1.28%
L 30/79	27/08/2020 15:06:46	CARNEGIE GOLD PTY LTD	Live	0.2767HA	<0.01%
L 30/88	12/01/2021 11:31:51	CARNEGIE GOLD PTY LTD	Live	4.8263HA	0.06%

## DEAD TENEMENTS AFFECTED (NOT SELECTED)

### LAND AFFECTED

Land ID	Purpose/Name	Land Type	Responsible Agency/Vesting	Encroached Percentage	
R 17013	"C" CLASS RESERVE COMMON	Reserve	RA:DEPARTMENT OF PLANNING, LANDS AND HERITAGE (SLSD) MANAGEMENT ORDER SHIRE OF MENZIES	2175.7633HA	29.04%
R 4376	"C" CLASS RESERVE RECREATION	Reserve	RA:DEPARTMENT OF PLANNING, LANDS AND HERITAGE (SLSD) MANAGEMENT ORDER TRUSTEES	12.8311HA	0.17%
R 4377	"C" CLASS RESERVE PUBLIC UTILITY	Reserve	DEPARTMENT OF PLANNING, LANDS AND HERITAGE (SLSD)	2.6702HA	0.04%



Land ID	Purpose/Name	Land Type	Responsible Agency/Vesting Er	icroached Area	Encroached Percentage
R 4690	"C" CLASS RESERVE POST & TELEGRAPH OFFICE	Reserve	DEPARTMENT OF 0.202 PLANNING, LANDS AND HERITAGE (SLSD)		IA <0.01%
R 4692	"C" CLASS RESERVE CHURCH SITE METHODIST	Reserve	DEPARTMENT OF PLANNING, LANDS AND HERITAGE (SLSD)	0.1012HA	<0.01%
र 4693	"C" CLASS RESERVE PUBLIC UTILITY	Reserve	DEPARTMENT OF PLANNING, LANDS AND HERITAGE (SLSD)	0.2024HA	<0.01%
र 4696	"C" CLASS RESERVE PUBLIC UTILITY	Reserve	DEPARTMENT OF PLANNING, LANDS AND HERITAGE (SLSD)	0.1012HA	<0.01%
२ ४६९७	"C" CLASS RESERVE PUBLIC UTILITY	Reserve	DEPARTMENT OF PLANNING, LANDS AND HERITAGE (SLSD)	1.7005HA	0.02%
₹ 5068	"C" CLASS RESERVE Reserve RA:DEPARTMENT 19.2237HA   WATER OF WATER AND ENVIRONMENTAL   REGULATION (SWWC) VEST: WATER & RIVERS   COMMISSION COMMISSION		0.26%		
R 7250	"C" CLASS RESERVE BATTERY SITE	Reserve	/e RA:DEPARTMENT OF 20.2325HA MINES, INDUSTRY REGULATION AND SAFETY VEST MINISTER FOR MINES W P L		0.27%
R 7423	"C" CLASS RESERVE MECHANICS INSTITUTE	Reserve	DEPARTMENT OF 0.1012HA PLANNING, LANDS AND HERITAGE (SLSD)		<0.01%
R 7543	"C" CLASS RESERVE EXCEPTED FROM SALE	Reserve	serve DEPARTMENT OF 0.4049HA PLANNING, LANDS AND HERITAGE (SLSD)		0.01%
R 7816	"C" CLASS RESERVE CEMETERY	Reserve	erve RA:SHIRE OF MENZIES 1.073HA VESTING SHIRE OF MENZIES		0.01%
₹ 8300	"C" CLASS RESERVE RACECOURSE	Reserve	rve RA:DEPARTMENT OF 6.4756HA PLANNING, LANDS AND HERITAGE (SLSD) MANAGEMENT ORDER TRUSTEES		0.09%
२ 8470	"C" CLASS RESERVE EXPLOSIVES	Reserve	RA:DEPARTMENT OF MINES, INDUSTRY REGULATION AND SAFETY MANAGEMENT ORDER MINISTER FOR MINES AND PETROLEUM	10.7103HA	0.14%



#### QUICK APPRAISAL - Public Use

Government of Western Australia Department of Mines, Industry Regulation and Safety

Page 3 of 7

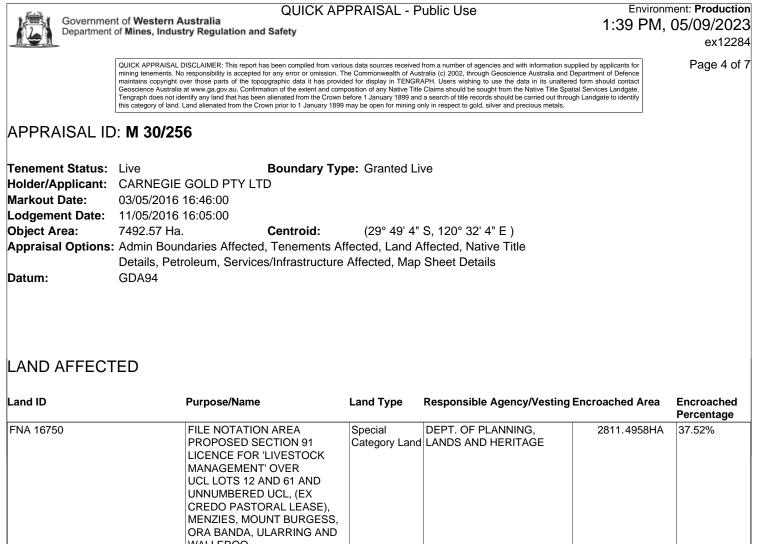
QUICK APPRAISAL DISCLAIMER: This report has been compiled from various data sources received from a number of agencies and with information supplied by applicants for mining tenements. No responsibility is accepted for any error or orisision. The Commonwealth of Australia (c) 2002, through Geoscience Australia and Department of Defence maintains copyright over those parts of the topographic data it has provided for display in TENGRAPH. Users wishing to use the data in its unaltered form should contact Geoscience Australia at www.ga.gov.au. Confirmation of the extent and composition of any Native Title Claims should be sought from the Native Title Spatial Services Landgate. Tengraph does not identify any land that has been alienated from the Crown before 1 January 1899 and a search of title records should be cautified ut through Landgate to identify this category of land. Land alienated from the Crown prior to 1 January 1899 may be open for mining only in respect to gold, silver and precious metals.

### APPRAISAL ID: M 30/256

Tenement Status:	Live Boundary Type: Granted Live		
Holder/Applicant:	CARNEGIE GOLD PTY LTD		
Markout Date:	03/05/2016 16:46:00		
Lodgement Date:	11/05/2016 16:05:00		
Object Area:	7492.57 Ha.	Centroid:	(29° 49' 4" S, 120° 32' 4" E )
Appraisal Options:	: Admin Boundaries Affected, Tenements Affected, Land Affected, Native Title		
	Details, Petroleum, Services/Infrastructure Affected, Map Sheet Details		
Datum:	GDA94		

### LAND AFFECTED

Land ID	Purpose/Name	Land Type	Responsible Agency/Vesting E	Incroached Area	Encroacheo Percentage
R 8720	"C" CLASS RESERVE CHURCH SITE SALVATION ARMY	Reserve	DEPARTMENT OF PLANNING, LANDS AND HERITAGE (SLSD)	0.1012HA	<0.01%
BEAUMONT STREET	Road Regional	Road Isolation	See Services for agency information	0.6377HA	0.01%
EVANSTON-MENZIES ROAD	Road Regional	Road Isolation	See Services for agency information	12.3686HA	0.17%
FIELDING STREET	Road Regional	Road Isolation	See Services for agency information	1.8274HA	0.02%
FORREST STREET	Road Regional	Road Isolation	See Services for agency information	1.8281HA	0.02%
KING STREET	Road Regional	Road Isolation	See Services for agency information	0.7288HA	0.01%
MOON STREET	Road Regional	Road Isolation	See Services for agency information	0.6376HA	0.01%
OWEN STREET	Road Regional	Road Isolation	See Services for agency information	0.7287HA	0.01%
ROAD	Road Regional	Road Isolation	See Services for agency information	57.091HA	0.76%
ROW	Road Regional	Road Isolation	See Services for agency information	0.6434HA	0.01%
ULARRING STREET	Road Regional	Road Isolation	See Services for agency information	1.6452HA	0.02%
Freehold Regional	Freehold Regional:26 Land parcels affected	Private/ Freehold	Landgate	2.4293HA	0.03%
395 403	Historical Pastoral Lease (C)	Lease	Department of Planning, Lands and Heritage	1322.3588HA	17.65%
395 429	Historical Pastoral Lease (C)	Lease	Department of Planning, Lands and Heritage	49.4216HA	0.66%
PL N049888	Pastoral Lease (C) RIVERINA	Lease	Department of Planning, Lands and Heritage	85.7997HA	1.15%
Unallocated Crown Land	Unallocated Crown Land:85 Land parcels affected	Cadastral	Landgate	5074.3095HA	67.72%
HSA 21350 1	Aboriginal Heritage Survey Areas		Department of Planning, Lands and Heritage	1001.056HA	13.36%
CPL 50	CALM PURCHASED FORMER LEASES CREDO P/L 3114/1086	Special Category Land	Dept. of Biodiversity, Conservation and Attractions	2144.713HA	28.62%
FNA 13408	FILE NOTATION AREA PROPOSED CONSERVATION ESTATE	Special Category Land	DEPT. OF PARKS AND WILDLIFE	2146.3531HA	28.65%



	WALLEROO.				
-	GROUNDWATER AREA GOLDFIELDS	•	Dept. of Water and Environmental Regulation	7492.5698HA	100%
			Dept. of Mines, Industry Regulation and Safety	7492.5698HA	100%

## NATIVE TITLE AREAS AFFECTED

NTRB ID	Name	NTRB	Description	Encroached Area	Encroached Percentage
ARB 13	Goldfields (ARB13)	NATIVE TITLE SERVICES GOLDFIELDS PO BOX 3007, EAST PERTH, WA, 6004 SAME AS CORRESPONDENCE	Aboriginal Representative Body	7492.5698HA	100%
Claimed FED No	CRT Name	Claimant Representative	Description	Encroached Area	Encroached Percentage
WAD647/201	7 Marlinyu Ghoorlie WC2017/007	BLACKSHIELD LAWYERS LEVEL 28, AMP TOWER, 140 ST GEORGES TERRACE, PERTH, WA, 6000 SAME AS CORRESPONDENCE	Native Title Claims	4227.5423HA	56.42%
Determined I CRT No	ED Name	Prescribed Body Corporate	Description	Encroached Area	Encroached Percentage
		no intersections			
ILUA Subject Matter ID	Name	ILUA Title	Description	Encroached Area	Encroached Percentage
		no intersections			

	Government of <b>Western Australia</b> Department of <b>Mines, Industry Regulati</b>	QUICK APPRAISAL - on and Safety	Public Use		nent: <b>Productior</b> 05/09/2023 ex12284
	mining tenements. No responsibility is a maintains copyright over those parts o Geoscience Australia at www.ga.gov.au Tengraph does not identify any land tha	s report has been compiled from various data sources recein accepted for any error or omission. The Commonwealth of the topopgraphic data it has provided for display in TEN . Confirmation of the extent and composition of any Native has been alienated from the Crown before 1 January 1899 m the Crown prior to 1 January 1899 may be open for mini	Australia (c) 2002, through Geoscience Australia (GRAPH. Users wishing to use the data in its un Title Claims should be sought from the Native Titl and a search of title records should be carried ou	and Department of Defence haltered form should contact e Spatial Services Landgate. through Landgate to identify	Page 5 of 7
APPRA	ISAL ID: <b>M 30/256</b>				
Holder/Ap Markout D Lodgemei Object Are	Date:   03/05/2016 16:46:00     nt Date:   11/05/2016 16:05:00     ea:   7492.57 Ha.     Options:   Admin Boundaries Aff		4" S, 120° 32' 4" E) I Affected, Native Title		
ENT No	Name	Managed By	Description	Encroached Area	Encroached Percentage
		no intersectior	IS		
Pre-1994 Leases			Description	Encroached Area	Encroached Percentage
		no intersectior	IS		
ID	Title Type	Holder/Applicant	15	Encroached Area	Encroached Percentage
SERVIC	ES / INFRASTRUCTUR	E AFFECTED			
Count	Layer	Description			
1	Mines and Mineral Deposits	British Lion,British Lio	n, (Undeveloped)		
1	Mines and Mineral Deposits	Charlie,Charlie - Mulli	ne, (Shut)		
1	Mines and Mineral Deposits	Coumbes,Coumbes,	(Undeveloped)		
1	Mines and Mineral Deposits		st Nickel, (Undeveloped)		
1	Mines and Mineral Deposits	Delta,Delta - Mulline,	,		
1	Mines and Mineral Deposits	•	nvironmental Group, (Shut)		
1	Mines and Mineral Deposits	Forehand, Forehand,			
1	Mines and Mineral Deposits Mines and Mineral Deposits	Giles,Giles - Davyhur	Star North, (Undeveloped)		
1	Mines and Mineral Deposits		n Marvel, (Undeveloped)		
1	Mines and Mineral Deposits	Golf,Golf Laterite, (Sh			
1	Mines and Mineral Deposits	Greater Pacific,Greater	er Pacific, (Undeveloped)		
131	Mines and Mineral Deposits	Historical Minesites			
1	Mines and Mineral Deposits	Lady Gladys Central,I	_ady Gladys Central, (Shut)		
1	Mines and Mineral Deposits	Lady Gladys N,Lady			
1	Mines and Mineral Deposits	Lady Gladys S,Lady C			
1	Mines and Mineral Deposits		adys / Golf Group, (Shut)		
1	Mines and Mineral Deposits Mines and Mineral Deposits	Lady Gladys,Lady Gla Malanti,Malanti, (Und			
1	Mines and Mineral Deposits		a Nickel Martins Zone, (Undeve	loped)	
1	Mines and Mineral Deposits	Mulline,Mulline - Rose			
1	Mines and Mineral Deposits		y Tailings, (Care and Maintena	nce)	
1	Mines and Mineral Deposits	Mulline,Mulline Group			
1	Mines and Mineral Deposits	Peach Tree,Peach Tr	ee - Mulline, (Shut)		



### QUICK APPRAISAL - Public Use

Government of Western Australia Department of Mines, Industry Regulation and Safety

Page 6 of 7

QUICK APPRAISAL DISCLAIMER: This report has been compiled from various data sources received from a number of agencies and with information supplied by applicants for mining tenements. No responsibility is accepted for any error or omission. The Commonwealth of Australia (c) 2002, through Geoscience Australia and Department of Defence maintains copyright over those parts of the topographic data it has provided for display in TENGRAPH. Users wishing to use the data in its unaltered form should contact Geoscience Australia awww.ga.gov.au. Confirmation of the extent and composition of any Native Title Claims should be sought from the Native Title Spatial Services Landgate. Tengraph does not identify any land that has been alienated from the Crown before 1 January 1899 and a search of title records should be carried out through Landgate to identify this category of land. Land alienated from the Crown prior to 1 January 1899 may be open for mining only in respect to gold, silver and precious metals.

APPRAISAL ID: M 30/256

Live Boundary Type: Granted Live		
CARNEGIE GOLD PTY LTD		
03/05/2016 16:46:00		
11/05/2016 16:05:00		
7492.57 Ha.	Centroid:	(29° 49' 4" S, 120° 32' 4" E )
Admin Boundaries Affected	, Tenements Affec	ted, Land Affected, Native Title
Details, Petroleum, Service	s/Infrastructure Aff	ected, Map Sheet Details
GDA94		
	CARNEGIE GOLD PTY LTI 03/05/2016 16:46:00 11/05/2016 16:05:00 7492.57 Ha. Admin Boundaries Affected Details, Petroleum, Services	CARNEGIE GOLD PTY LTD 03/05/2016 16:46:00 11/05/2016 16:05:00 7492.57 Ha. <b>Centroid:</b> Admin Boundaries Affected, Tenements Affec Details, Petroleum, Services/Infrastructure Aff

## SERVICES / INFRASTRUCTURE AFFECTED

Count	Layer	Description
1	Mines and Mineral Deposits	Red Leap,Red Leap, (Shut)
1	Mines and Mineral Deposits	Riverina North, Riverina North, (Proposed)
1	Mines and Mineral Deposits	Riverina South, Riverina South, (Proposed)
1	Mines and Mineral Deposits	Silver Tongue, Silver Tongue, (Undeveloped)
1	Mines and Mineral Deposits	Sunraysia North, Sunraysia North, (Undeveloped)
1	Mines and Mineral Deposits	Tailings, Riverina Sands, (Shut)
1	Mines and Mineral Deposits	Victoria Workings, Victoria Workings, (Undeveloped)
1	Mines and Mineral Deposits	WRD,Riverina WRD, (Proposed)
1	Mines and Mineral Deposits	Young Australian, Young Australian - Echo, (Shut)
1	Mines Operating or Under Development	Riverina Pit, Riverina Openpit, (Operating)
1	Mines Operating or Under Development	Riverina UG, Riverina Underground, (Operating)
1	Mines Operating or Under Development	Roads, Riverina Roads and Infrastrucrure Corridor, (Operating)
3955	Abandoned Mines Inventory	
3	Building	
3	Fences	Fence
1	Hydrology Point Feature	BoreAndWindmill
1	Hydrology Point Feature	WellAndWindmill
1	Landing Ground	UnlicensedLandingGround
1	Partial Tenement Survey	RESERVE 11194
4	Road Network	Minor, Davyhurst-Mulline Rd, LGA
14	Road Network	Minor, Evanston-Menzies Rd, LGA
2	Road Network	Minor, LGA
2	Road Network	Minor, Riverina-Snake Hill Rd, LGA
16	Road Network	Track
1	Road Network	Track, DEC
1	Standard Survey Marks	MENZIES 10
1	Standard Survey Marks	MENZIES 18
1	Standard Survey Marks	MENZIES 3
1	Standard Survey Marks	MENZIES 4
3	Survey Traverse Line	P.J. WATT FB 2
29	Watercourse Line	
1	Homestead	Riverina

### MAP SHEETS AFFECTED

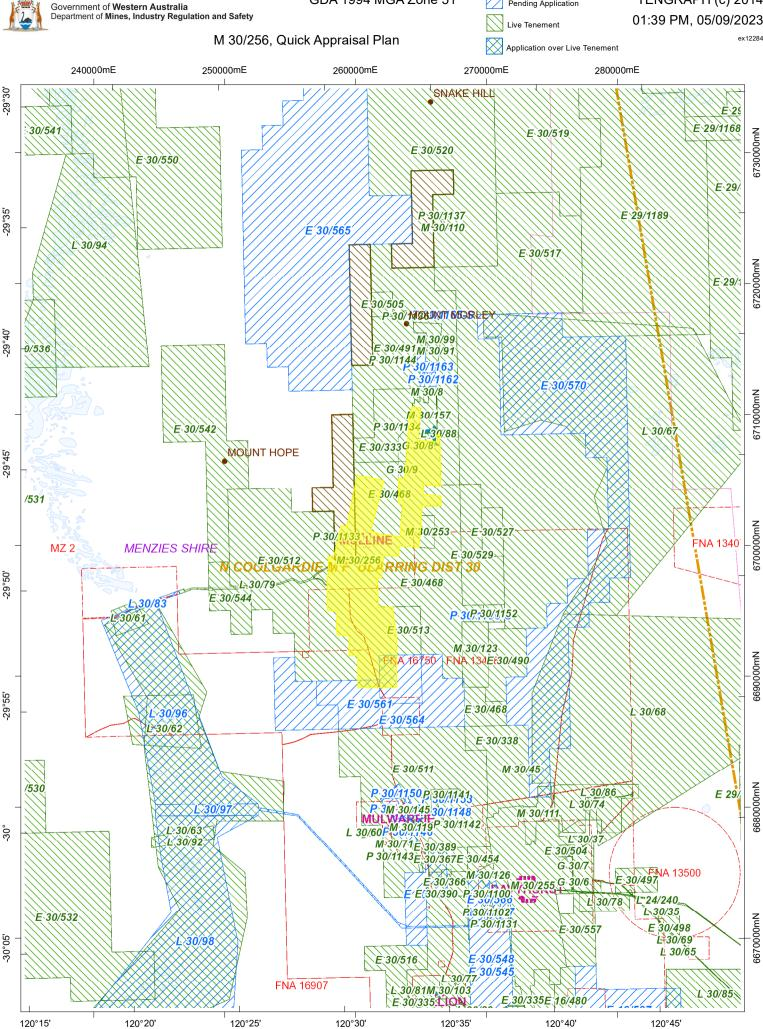
Map Sheet Id	Map Sheet Name	Map Scale	Encroached Area	Encroached Percentage
SH5105	MENZIES	1:250,000 Mapsheet Index	7492. 5698HA	100%
2938	MULLINE	1:100,000 Mapsheet Index	248. 8463HA	3.32%

, šelek v		QUICK APPRAISAL - Public Use	Environment: Product
	nt of Western Australia of Mines, Industry Regulation a	and Safety	1:39 PM, 05/09/202 ex122
	mining tenements. No responsibility is accept maintains copyright over those parts of the t Geoscience Australia at www.ga.gov.au. Com Tengraph does not identify any land that has t	It has been compiled from various data sources received from a number of agencies and with information ted for any error or omission. The Commonwealth of Australia (c) 2002, through Geoscience Australia a topopgraphic data it has provided for display in TENGRAPH. Users wishing to use the data in its una firmation of the extent and composition of any Native Title Claims should be sought from the Native Title enen alienated from the Crown before 1 January 1999 and a search of title records should be carried out Crown prior to 1 January 1899 may be open for mining only in respect to gold, silver and precious meta	an supplied by applicants for and Department of Defence altered form should contact Spatial Services Landgate. through Landgate to identify
APPRAISAL IE	): <b>M 30/256</b>		
Tenement Status:	Live	Boundary Type: Granted Live	
Tenement Status: Holder/Applicant:	Live CARNEGIE GOLD PTY L		
Holder/Applicant: Markout Date:	CARNEGIE GOLD PTY L		
Holder/Applicant: Markout Date: Lodgement Date:	CARNEGIE GOLD PTY L 03/05/2016 16:46:00		
Holder/Applicant: Markout Date: Lodgement Date: Object Area:	CARNEGIE GOLD PTY L 03/05/2016 16:46:00 11/05/2016 16:05:00 7492.57 Ha. : Admin Boundaries Affecte	TD	

# MAP SHEETS AFFECTED

Map Sheet Id	Map Sheet Name	Map Scale	Encroached Area	Encroached Percentage
3038	RIVERINA	1:100,000 Mapsheet Index	7243. 7235HA	96.68%
SH51	KALGOORLIE	1:1,000,000 Mapsheet Index	7492. 5698HA	100%

---END OF REPORT---



has been compiled from various data sources received from a number of agencies and by applicants for mining temements. No responsibility is accepted for any error or omisis when driv Auratia (2020), through Geoscience Australian and the Department of Defer in the unaitered form should contact Cencicinean Australian at www ga goovau. Confirmatio not substrate form should contact Cencicinean Australian at www ga goovau. Confirmation contaction of any Nature Title Caines should be sought from the Nature Title Spatial Service "Pational Lease lind and Pre 1994 mining confined to Nharnawanga Wajarri and Ngar is determination boundary."

TENGRAPH (c) 2014

Pending Application

Scale: 1:288,895

5.5

16.5

22

27.5 km